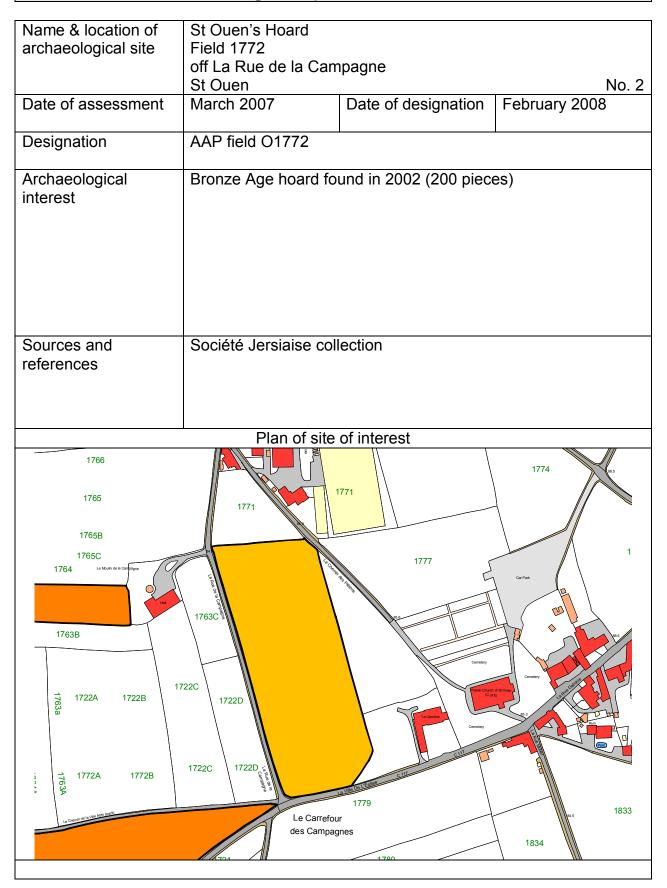
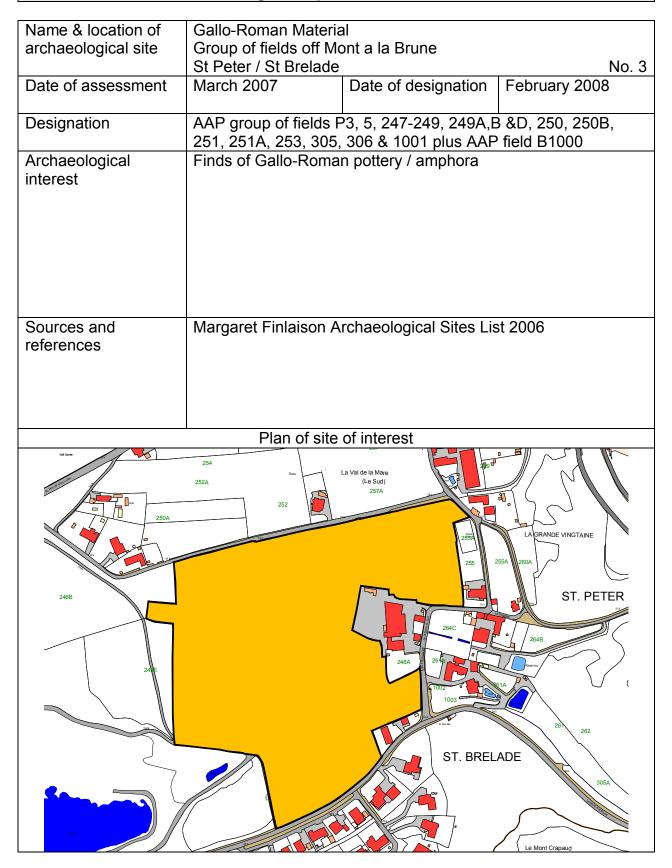
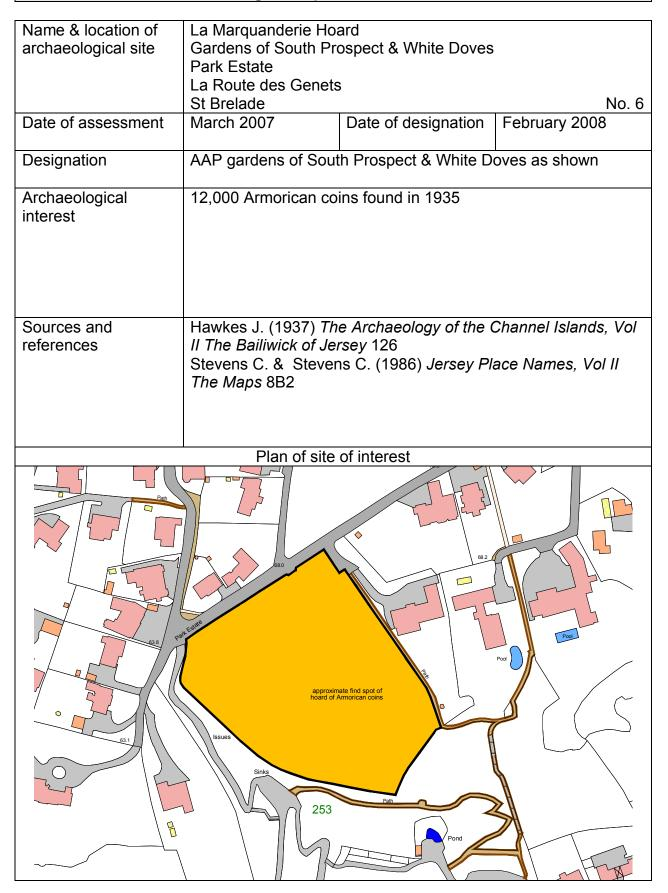
Name & location of archaeological site	Cadoret Hoard Field 341 off La Rue de Crabbe St Mary No. 1		
Date of assessment	March 2007Date of designationFebruary 2008		
Designation	AAP field My341	I	<u> </u>
Archaeological interest	Bronze Age hoard fo	und in 1995 (178 piec	es)
	The Cadoret bronze hoard is the largest collection of Bronze Age artefacts ever found in the island. It consists of 178 pieces of broken weapons, tools, ornaments and casting debris. The fact that many of the objects in the hoard had been deliberately broken into small manageable pieces suggests that it was a typical founder's hoard - a bronze smith had probably collected the pieces for re-use but it is unknown why he failed to return to its hiding place.		
Sources and references	Société Jersiaise collection		
	Plan of site	of interest	
337 337A 3		342 343	344
364		359	356



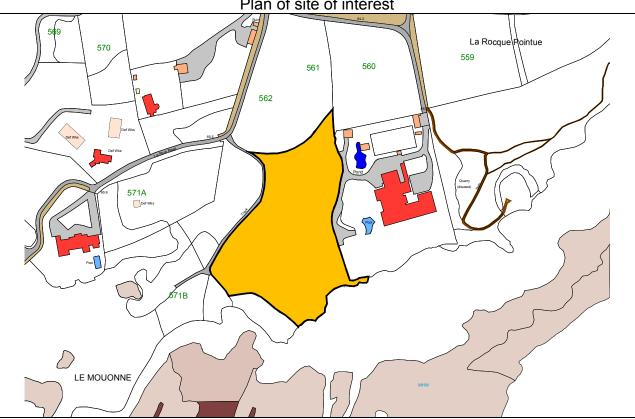


Name & location of archaeological site	La Blanche Pierre Field 788			
	off La Rue de la Blanche Pierre			
	St Lawrence No			
Date of assessment	March 2007	Date of designation	February 2008	
Designation	AS field L788			
Archaeological interest	Bronze Age hoard found in 1976 (114 pieces in an urn). Also site of a menhir, described 1870, buried by farmer. The menhir is associated with folklore and people knocked pieces off as good luck charms.			
Sources and		ns C. (1986) <i>Jersey Pl</i>	ace Names, Vol II	
references	The Maps 6D1	a Archanology of the	Channel Islanda Viel	
	I The Bailiwick of Jei	e Archaeology of the ( rsev_307	Shannei Islanus, voi	
		ogical Sites Report pre	pared for the Island	
		ittee by J Hibbs and M	Finlaison 1976	
	Class 4 Brian Phillippe College	tion (co-ordinates 619	507)	
	Brian Frinipps Collec		507)	
	Plan of site	of interest		
789	Pool			
pc	ossible site of menhir	61.5	794	
	La Rue de la Blanche Pierre			

Name & location of archaeological site	Mainlands Hoard Field 864 off Rue de Haut St Lawrence		No. 5
Date of assessment	March 2007	Date of Designation	February 2008
Designation	AAP Field L864		
Archaeological interest	Bronze Age hoard fo	und in 1871	
Sources and references	Hawkes J. (1937) <i>The Archaeology of the Channel Islands, Vol II The Bailiwick of Jersey</i> 106 Stevens C. & Stevens C. (1986) <i>Jersey Place Names, Vol II The Maps</i> 6D3		
846B	Plan of site	of interest	Pool Pool 97 867 LE BAS I



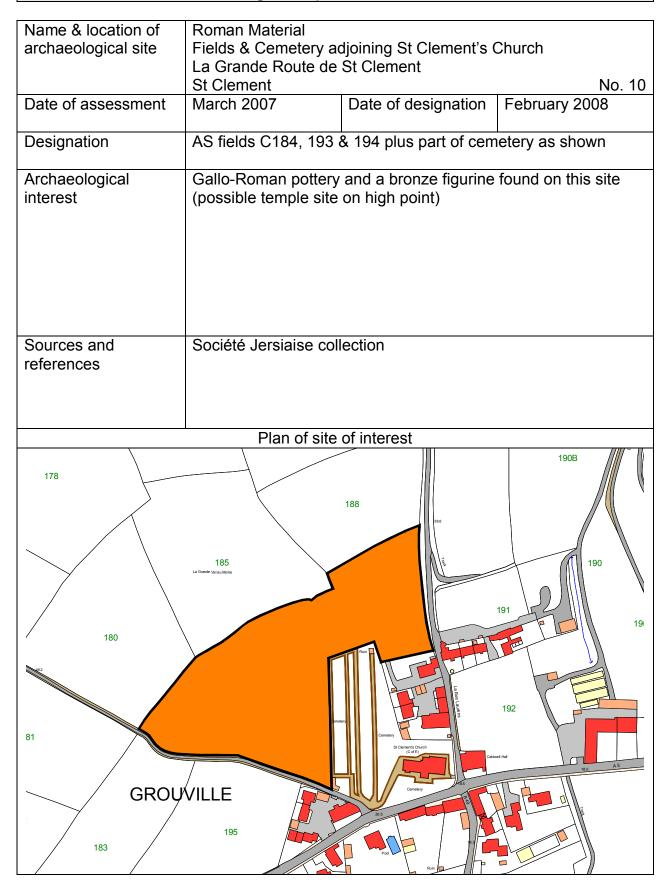
Name & location of archaeological site	Bronze Hoard Fields 561A & 562B off La Rue Baal St Brelade		
			No. 7
Date of assessment	March 2007	Date of designation	February 2008
Designation	AAP fields B561A &	562B	
Archaeological interest	Bronze Age hoard bu	uried here	
Sources and references	Stevens C. & Stever The Maps 8D1	ns C. (1986) <i>Jersey Pl</i>	ace Names, Vol II
Plan of site of interest			



Chief Executive Officer: Andrew Scate BA (Hons), Dip TP, MRTPI, MinstLM Director of Planning: Peter Thorne, M.R.T.P.I., M.C.M.I.

Name & location of archaeological site	Town Mill Hoard off Le Mont de la Trir	nite		
	St Helier No. 8			
Date of assessment	January 2008	Date of designation	February 2008	
Designation	AAP for gardens at Villa Rapello, Le Mont de la Trinite & Nos.57-61 Le Vier Mont as shown			
Archaeological interest	88 bronze axes found	d here		
Sources and references	II The Bailiwick of Jei	e Archaeology of the o rsey 107 ns C. (1986) Jersey Pl		
	Plan of site	of interest		
		Le Mont de le		
25.4 Let Mont				
eau Valion Garden		16.9		

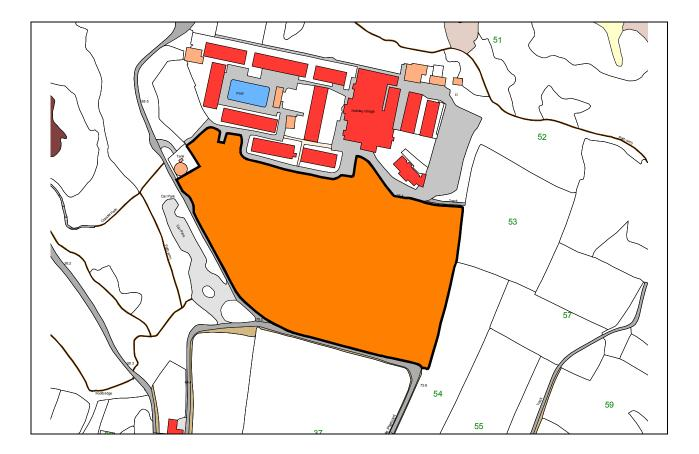
Name & location of archaeological site	Jadeite Axe Find Spot Field 724 off Le Mont es Neaux			
Date of assessment	St Saviour March 2007	Date of designation	No. 9 February 2008	
Designation	AAP field S724			
Archaeological interest	Rare Neolithic polishe	ed jadeite stone axe.		
	Axe-head made about 4,500 years ago of Jadeite from the Alps of Northern Italy. One of the finest of its type ever found in the British Isles. Its craftsmanship and high polish may mean that it was a purely ceremonial piece.			
Sources and	Jersey Heritage Trus	t collection		
references				
	Plan of site	of interest		
Technological and the contraction of the contractio				
8 : 1 June June June June June June June June				



Chief Executive Officer: Andrew Scate BA (Hons), Dip TP, MRTPI, MinstLM Director of Planning: Peter Thorne, M.R.T.P.I., M.C.M.I.

Name & location of archaeological siteDate of assessmentDesignationArchaeological interest	Le Câtillon Hoard Fields 176A-C off Le Câtillon Grouville March 2007 AAP fields G176A, 1 Internationally import	Date of designation 76B & 176C ant late Iron Age coin	No. 11 February 2008 hoard found in 1957
Sources and references	Société Jersiaise collection Stevens C. & Stevens C. (1986) <i>Jersey Place Names, Vol II</i> <i>The Maps</i> 11A1		
	Plan of site	of interest	
	181 181 183 183 184 184 184 184 184 184 184 184	171A 171B 177A 177A	

Name & location of archaeological site	Plémont Flint Scatter Area Fields 44-49 South of Plemont Holiday Village St Ouen No. 12		
Date of assessment	March 2007	Designation	February 2008
Designation	AS fields O44-49		
Archaeological interest	Flint Scatter Area. The distribution of flint scatters over the landscape indicates areas of prehistoric activity and might represent areas of prehistoric settlement.		
Sources and references	Société Jersiaise collection Hawkes J. (1937) <i>The Archaeology of the Channel Islands, Vol</i> <i>II The Bailiwick of Jersey</i> 189 Patton M. (1995) <i>Neolithic Communities of the Channel Islands,</i> BAR 240 Stevens C. & Stevens C. (1986) <i>Jersey Place Names, Vol II</i> <i>The Maps</i> 1A2		
Plan of site of interest			



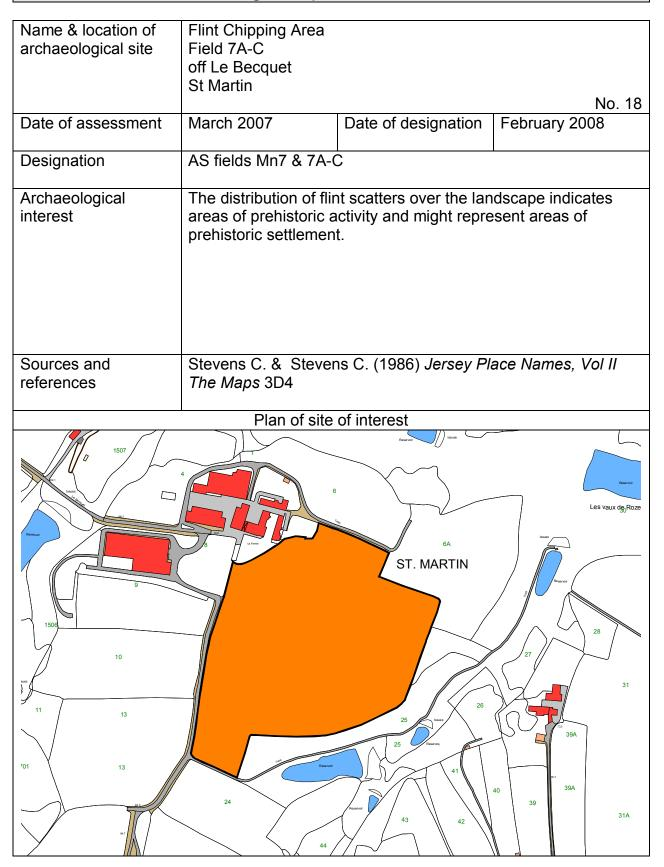
Name & location of	Flint Chipping Area				
archaeological site	Field 58				
	East of Plemont Holiday Village				
	St Ouen				
			No. 13		
Date of assessment	March 2007	Date of designation	February 2008		
Designation	AS field O58				
Archaeological		The distribution of flint			
interest		areas of prehistoric ac	tivity and might		
	represent areas of pr	ehistoric settlement.			
Sources and	Stevens C. & Stever	ns C. (1986) Jersey Pl	ace Names. Vol II		
references	The Maps 1A2				
	Société Jersiaise col	lection			
	Brian Phillipps Collec				
	Dhan i milipps Collec				
	Plan of site	of interest			
	$\bigwedge$	~~~~~~~~~~~~~~~~~~~~~~~~~~~~~~~~~~~~~~~			
	2				
		$\leq$ / /			
Tace	$\gamma$		$\langle$		
53					
			GROS		
	′ 7				
	16				
	$\checkmark$				
54		Waterfail	C C		
	59				
55	$\langle \rangle$	< / ·			
56			$\checkmark$		
			$/ / \backslash \lambda$		
	N	/			

Name & location of archaeological site	Grosnez Racecourse Flint Scatter Area Le Chemin des Landes St Ouen No. 14			
Date of assessment	March 2007			
Designation	AS Grosnez Raceco	urse as shown	1	
Archaeological interest	The distribution of flint scatters over the landscape indicates areas of prehistoric activity and might represent areas of prehistoric settlement.			
Sources and references	Stevens C. & Stevens C. (1986) <i>Jersey Place Names, Vol II</i> <i>The Maps</i> 1A3 Société Jersiaise collection Brian Phillipps Collection			
E over				

Name & location of	Les Marionneux Flint Scatter Area			
archaeological site	Field 168 & area between Mourier Valley and La Grande Rue			
	St Mary		No. 15	
Date of assessment	April 2007	Date of designation	February 2008	
		Dute of designation		
Designation	AS field My168 & are Rue as shown	ea between Mourier Va	alley and La Grande	
Archaeological interest	The distribution of flint scatters over the landscape indicates areas of prehistoric activity and might represent areas of prehistoric settlement.			
Sources and references	Stevens C. & Steven The Maps 2A Société Jersiaise col Brian Phillipps Collec		ace Names, Vol II	
	Plan of site	of interest		
Plan of site of interest				
ALAISE LA TOURAILLE (DEVIL'S HOLE) 12 163	164		LE NORD 170 Le rotation and 170	

Name & location of archaeological site	La Col de la Rocque Fields 149, 151A plus area of headland north of La Rue des Touettes St Mary No. 16			
Date of assessment	April 2007	Date of designation	February 2008	
Designation	AS fields My149, 151	A plus area of headla	nd as shown	
Archaeological interest	Important Mesolithic assemblage. The distribution of flint scatters over the landscape indicates areas of prehistoric activity and might represent areas of prehistoric settlement.			
Sources and references	Société Jersiaise coll Hawkes J. (1937) <i>Th</i> <i>II The Bailiwick of Jel</i>	e Archaeology of the (	Channel Islands, Vol	
	Plan of site	of interest		
SI boundary defined by M+TV	Autom 148 152   ST. MARY 153 tsue   141 147 146 154			

Name & location of archaeological site	L'Etacquerel Flint Scatter Area Fields 632, 639 and area northwest of La Route des Côtes du Nord Trinity No. 17		
Date of assessment	January 2008	Date of designation	February 2008
Designation	AS fields T632 & 639 and area northwest of La Route des Côtes du Nord as shown		
Archaeological interest	Flint Chipping Area. The distribution of flint scatters over the landscape indicates areas of prehistoric activity and might represent areas of prehistoric settlement. Also site of tumuli north of fields 625 & 626.		
Sources and references	Stevens C. & Stevens C. (1986) <i>Jersey Place Names, Vol II</i> <i>The Maps</i> 3D2 & 3D4 Société Jersiaise collection Brian Phillipps Collection Hawkes J. (1937) <i>The Archaeology of the Channel Islands, Vol</i> <i>II The Bailiwick of Jersey</i> 190 Patton M. (1995) <i>Neolithic Communities of the Channel Islands,</i> BAR 240		
	Plan of site	of interest	
Plan of site of interest			641 641 642 675 875



Chief Executive Officer: Andrew Scate BA (Hons), Dip TP, MRTPI, MinstLM Director of Planning: Peter Thorne, M.R.T.P.I., M.C.M.I.

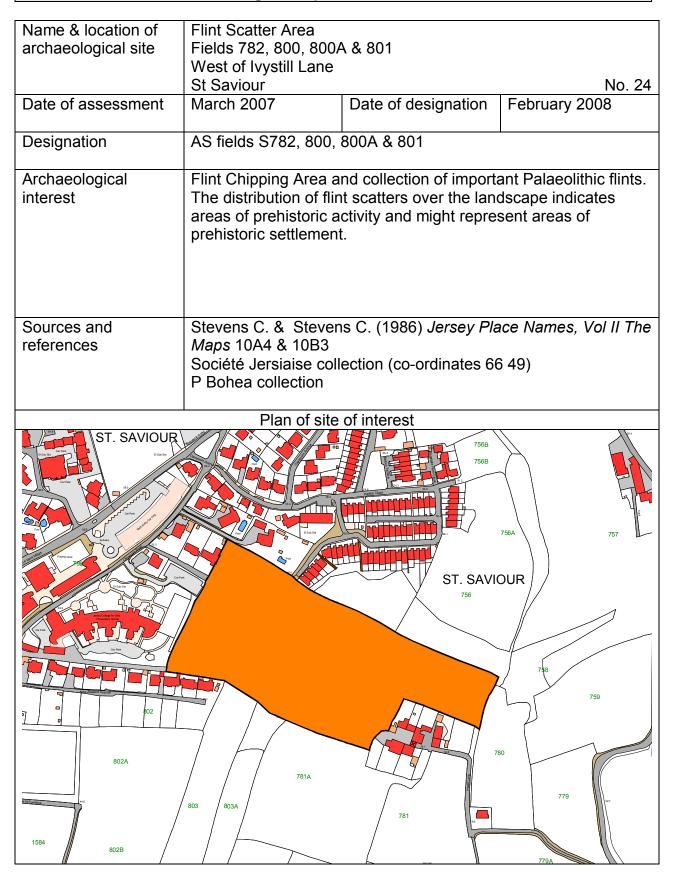
Name & location of	St Martin's Arsenal Flint Chipping Area		
archaeological site	Field 772		
	off La Rue du Clos Fallu		
	St Martin		
			No. 19
Date of assessment	March 2007	Date of designation	February 2008
Designation	AS field Mn772		
Archaeological	La Hougue Bie Museum holds in its collection an important lithic		
interest	assemblage associat	ted with this site. They	are part of the
	Watson collection of	artefacts collected sor	ne time around the
	1920s and consist of	flint cores and worked	flints, mainly
	scrapers. They date	to the Neolithic or Broi	nze Age period.
		ar indication that the a	
	-	ago and was possibly a	
		cation that there is imp	ortant in-situ remains
-	still buried below the		
Sources and		ns C. (1986) <i>Jersey Pl</i>	ace Names, Vol II
references	The Maps 7B2		
	Dian of eite	of interest	
	Plan of site		
100.6 St Martin's Arsenal			
El Sub Sta Cen	B Sub Sta Centery		
			765A
		770	
ST. MARTIN			
102.9			
i ce Risada			
	775		
1509 (S1)			
102.5			
			768A
		1	

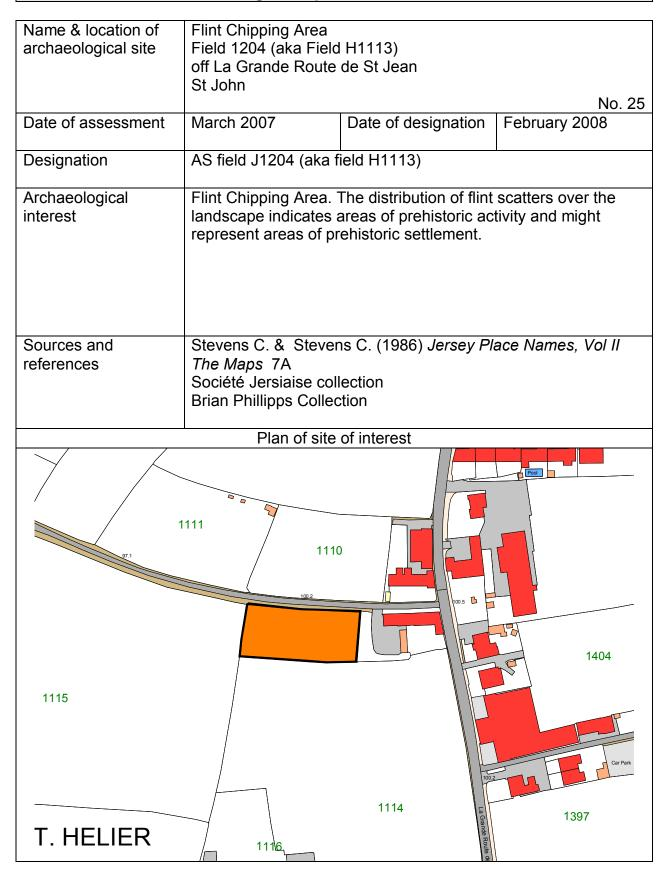
Name & location of archaeological site	Corbière Flint Scatter Area Field 427 plus adjacent areas La Rue de la Corbiere St Brelade		
Date of assessment	April 2007	Data of designation	No. 20
	April 2007 Date of designation February 2008		
Designation	AS field B427 plus adjacent areas as shown		
Archaeological interest	The distribution of flint scatters over the landscape indicates areas of prehistoric activity and might represent areas of prehistoric settlement.		
Sources and	Société Jersiaise coll	ection	
references	Brian Phillipps Collec	tion	
	Plan of site	of interest	
ST. BRELADE			
Pod			
SI bountary 10m radius Si bountary 10m radius We des Marthes			
objere Pool Hole			

Name & location of archaeological site	La Pulente Flint Scatter Area Coastal strip west of La Route de la Pulente St Brelade No. 21		
Date of assessment	April 2007	Date of designation	February 2008
Designation	AS coastal strip as s	hown	•
Archaeological interest	Flint scatter area associated with habitation site on L'Oeillere Headland.		
Sources and references	Stevens C. & Stevens C. (1986) <i>Jersey Place Names, Vol II</i> <i>The Maps</i> 8A2 Société Jersiaise collection		
	Plan of site	of interest	
	Plan of site of interest		

Name & location of	Beauport Flint Scatter Area		
archaeological site	Field 575		
	East of La Verte Rue	;	
	St Brelade		No. 22
Date of assessment	March 2007	Date of designation	February 2008
			rebluary 2000
Designation	AS field B575		
Archaeological	The distribution of flir	nt scatters over the lan	dscape indicates
interest	areas of prehistoric a	ctivity and might repre	esent areas of
	prehistoric settlemen	t.	
Sources and	Société Jarciaigo fiel	dwork (an ordination 5	76 470)
references		dwork (co-ordinates 5	
relefences	BAR 240	olithic Communities of	the Channel Islands,
	DAR 240		
	Plan of site	of interest	
			582
	579		
		581	
		199.0	
	578		
57			
550 547 576		- TK	
		Issues	-
548			
			Y
548 547 576	548 547 576		
Spreads			
	LE BEAU PORT		
		T ( )	
			Sand

	1		
Name & location of archaeological site	Noirmont Flint Scatter Area Area of field 678 (southwest of Portelet House) St Brelade No. 23		
Date of assessment	March 2007	Date of designation	February 2008
Designation	AS 100m radius from centre of building in area of field B678 (southwest of Portelet House) as shown		
Archaeological interest		ne distribution of flint s areas of prehistoric ac rehistoric settlement.	
Sources and references	Stevens C. & Stevens C. (1986) Jersey Place Names, Vol II The Maps 9C3 Brian Phillipps Collection 23 Hawkes J. (1937) The Archaeology of the Channel Islands, Vol II The Bailiwick of Jersey 190 Plan of site of interest		
LE FRET	ST. BRELADE		





26	Grosnez Common Flint Scatter Area St Ouen	Archaeological interest within existing Les Landes SSI
27	Les Landes Flint Scatter Area St Ouen	Archaeological interest within existing Les Landes SSI
28	Grosnez Hurel Flint Scatter Area St Ouen	Archaeological interest within existing Les Landes SSI
29	Mr Greenwood's Mound Flint Scatter Area near Grosnez Castle St Ouen	Archaeological interest within existing Les Landes SSI
30	Grand Canal du Squez Flint Scatter Area (north & south sites) St Ouen	Archaeological interest within existing Les Landes SSI